

# **Appendix G**

# **Sutton Way Boulevard, Ellesmere Port**

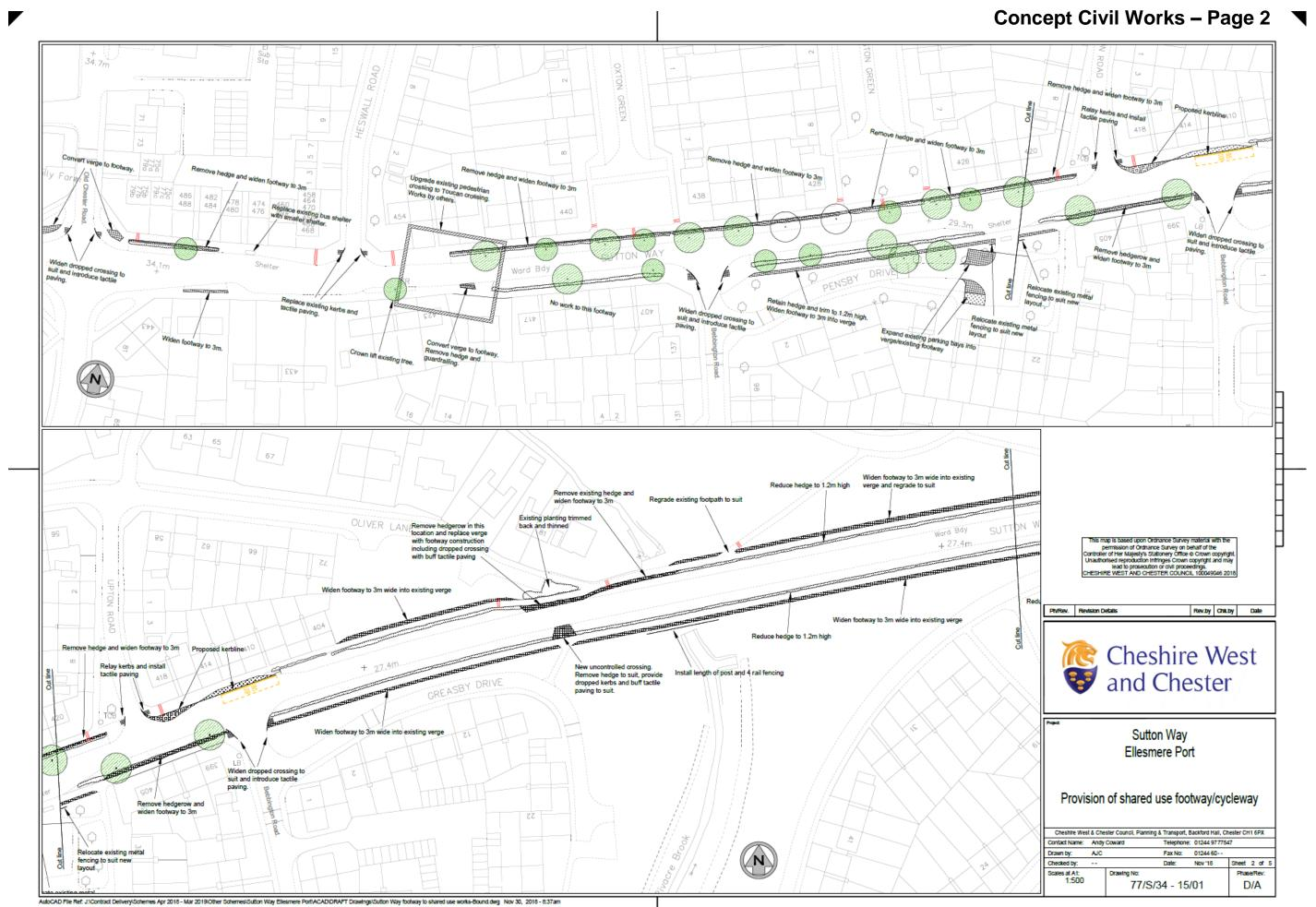
Prelim and Concept Drawings include:

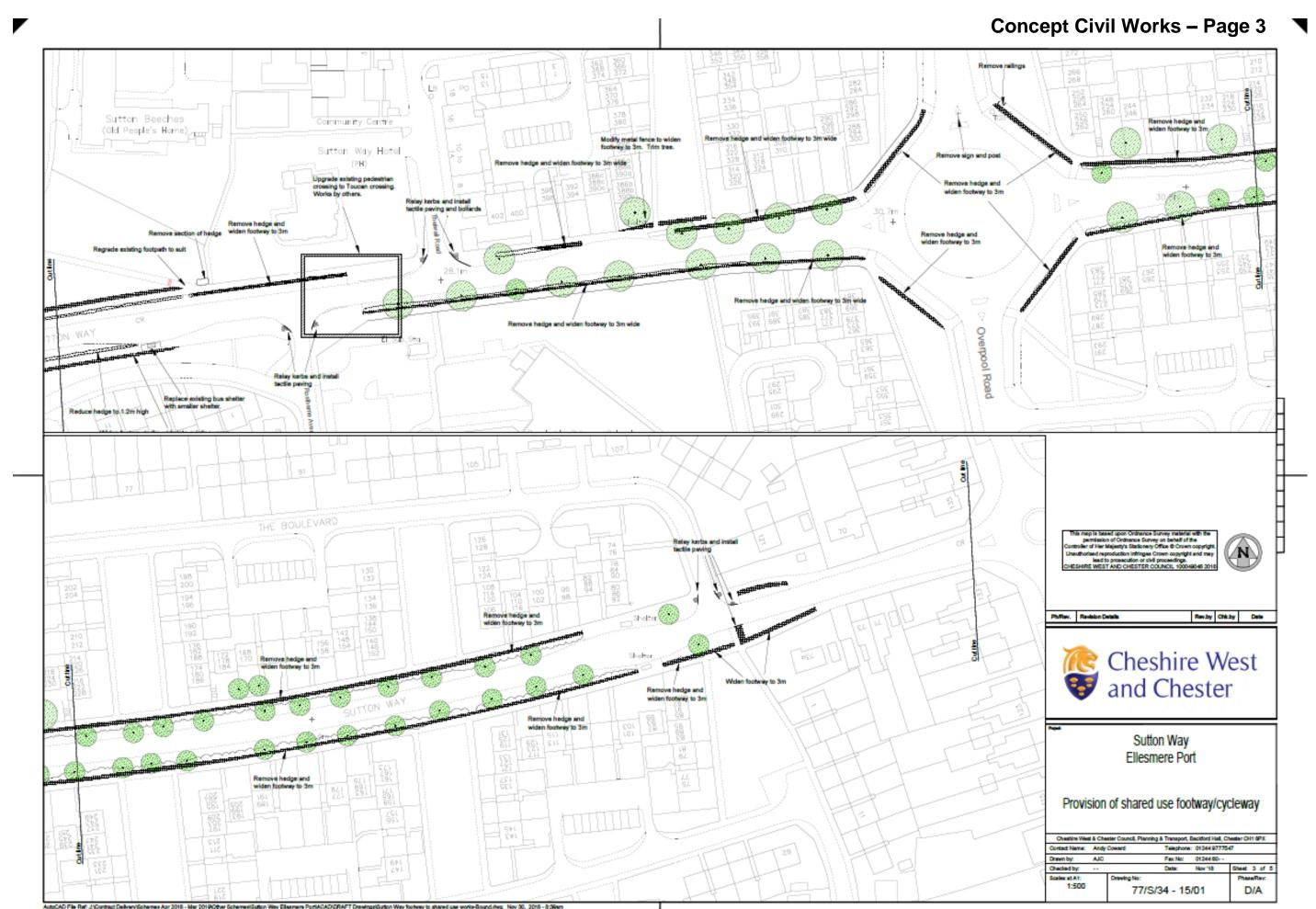
Concept Civils Works – Page 1 Concept Civils Works – Page 2 Concept Civils Works – Page 3 Concept Civils Works – Page 4 Concept Civils Works – Page 5

Concept Landscaping Works – Page 1 Concept Landscaping Works – Page 2 Concept Landscaping Works – Page 3

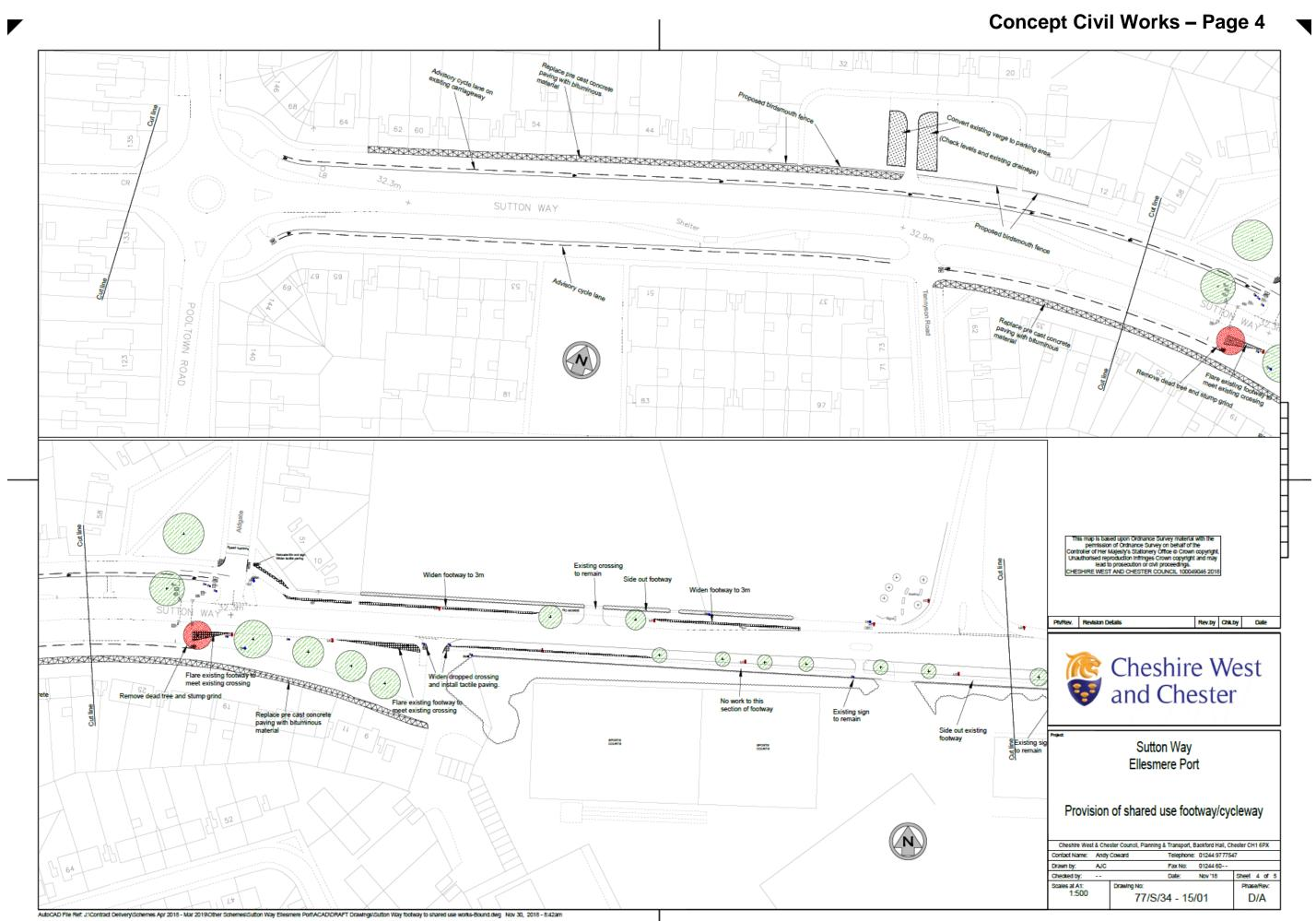
Concept Visuals (Sections & Elevations) – Page 1 Concept Visuals (Sections & Elevations) – Page 2

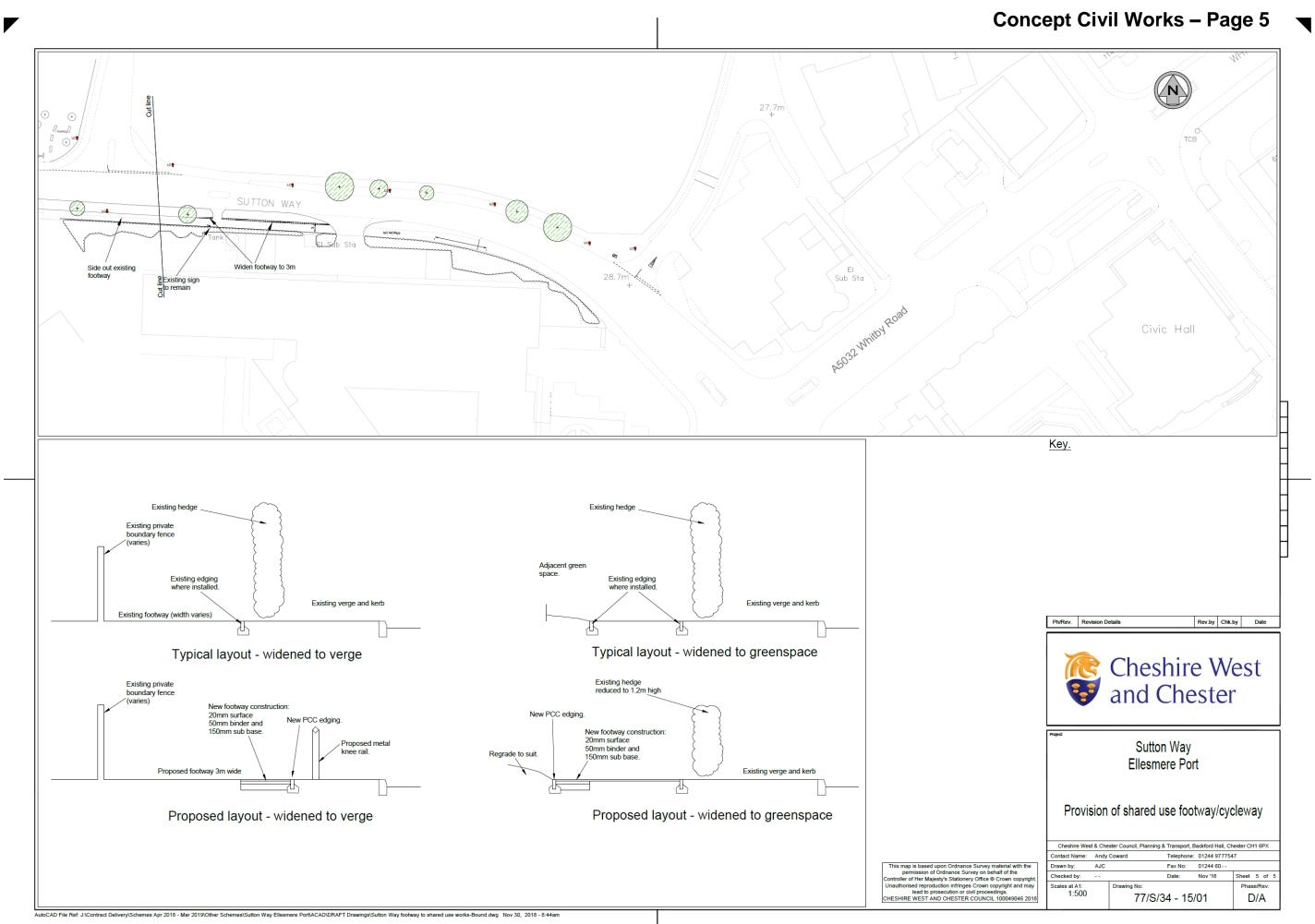


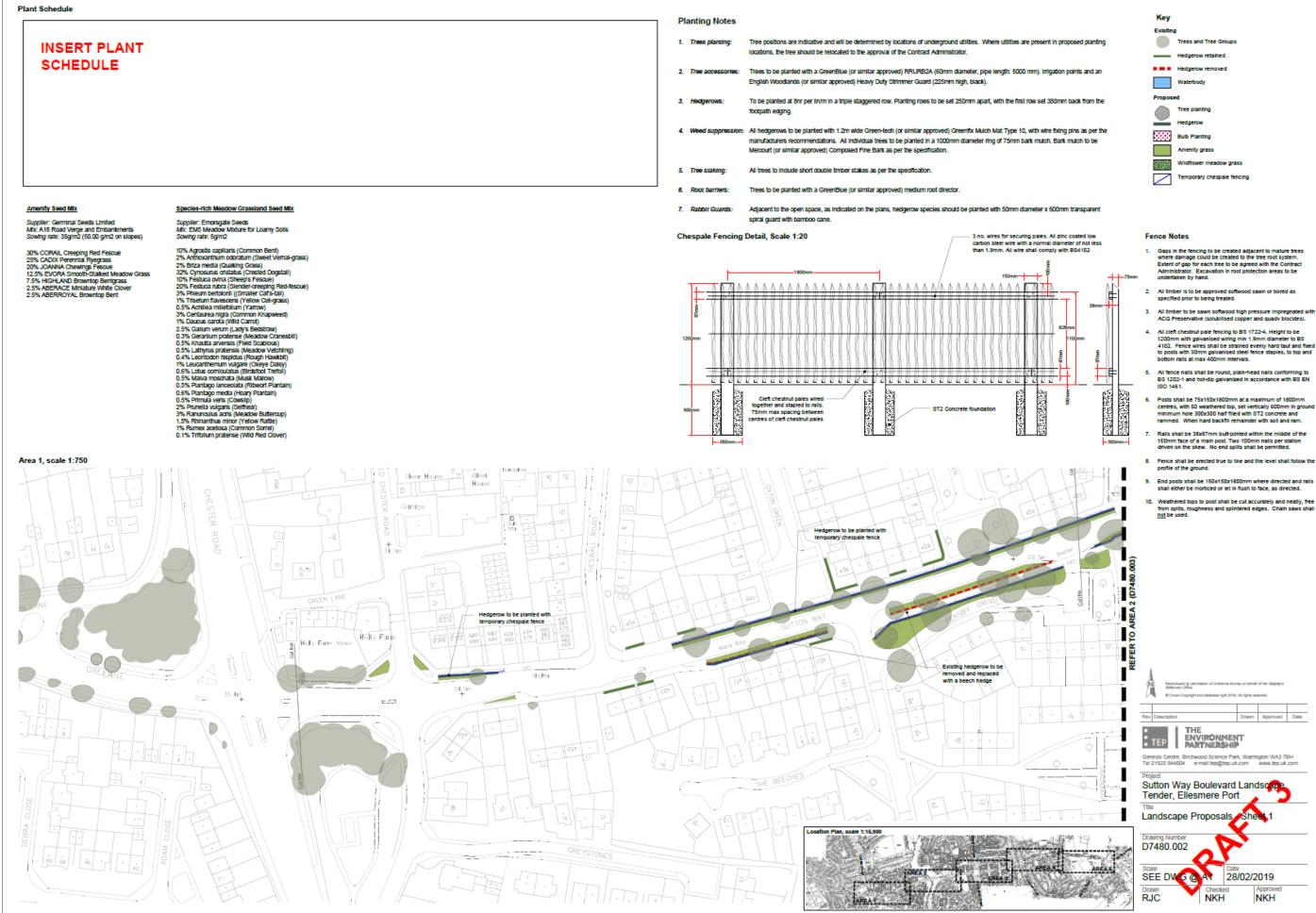




Т







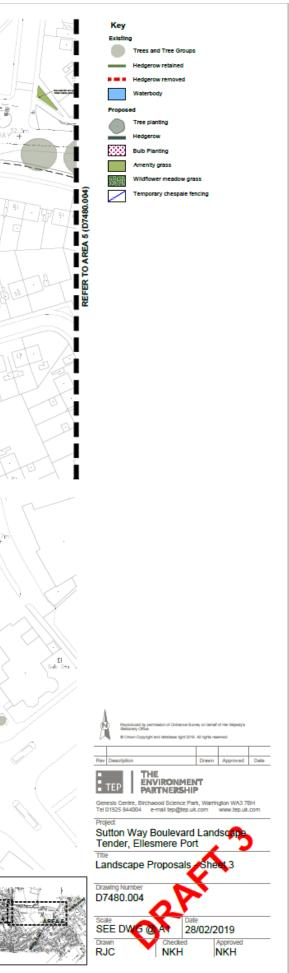
# **Concept Landscaping Works – Page 1**

# **Concept Landscaping Works – Page 2**



# Concept Landscaping Works – Page 3









Project Sutto Title Existi IN748 Drawing IN748

# Concept Visuals (Sections & Elevations) – Page 1

A			
V	)	1	
		ĺ	

Reproduced by permission of Ordnance Survey on behalf of Her Majesty's Stationery Office.

© Crown Copyright and database right 2010. All rights reserved.

Rev	Description	Drawn	Approved	Date

# TEP PARTNERSHIP

Genesis Centre, Birchwood Science Park, Warrington WA3 7BH Tel 01925 844004 e-mail tep@tep.uk.com www.tep.uk.com

### Sutton Way Boulevard, Ellesmere Port

### Existing and Proposed Sections

rawing N	Number			
1748	0.001			
rawn	Checked	Approved	Scale	Date



# **Concept Visuals (Section**





Gene Tel 0 Projec Sutt Title Prop

Drawin

Drawn SO

ons & Elevations	s) –	Pag	je 2	
	200	- 17		
Reproduced by permission of Ordnance Survey or Stationery Office. © Crown Copyright and database right 2010. All rig				
Description	Drawn	Approved	Date	
Description THE ENVIRONMENT EN	Drawn h WA3 7Bł w.tep.uk.c			
pposed Elevation				
ving Number 7480.002				
m Checked Approved Scale RJC RJC 1:200 @ A3	1998 (March 1997)	ate 3/07/2019	9	